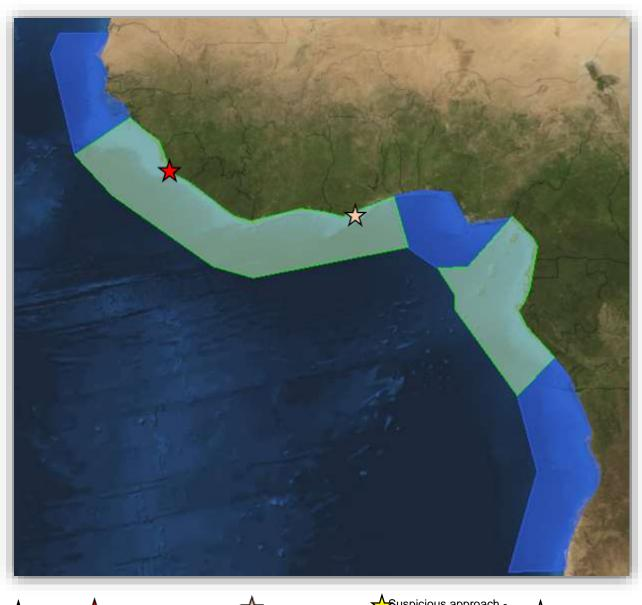


## **OVERVIEW**

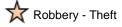
# Two events have been reported to MDAT-GOG this week.

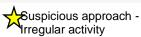
Hijack: 0 Attack:0 Boarding: 1 Suspicious Approach: 0 Robbery - Sea theft:1 Sighting/Irregular Activity:0













MDAT – GoG reports are primarily based upon information sent by vessels using the Voluntary Reporting Scheme. Masters and CSOs are encouraged to report as early as possible, events or sightings with as much detail as possible to allow MDAT-GOG to initiate the appropriate response.

Sometimes incomplete reports cause delay to the issue of Warnings or Advisories and our ability to contact Local Law Enforcement assets for assistance. Masters are requested to call MDAT-GoG (+33 298 228888) at the time of any incident occurring. This phone number is monitored permanently (24/7/365).

It is requested the Masters contact MDAT-GoG as soon as possible to facilitate quick actions by the MDAT-GoG and their regional contacts

| TYPE     | AREA | POSITION                | SUMMARY OF EVENT   | Information reported to coastals authorities |
|----------|------|-------------------------|--|--|
| BOARDING | F    | 07°11'31N<br>013°16'35W | MDAT-GOG have been made aware of a boarding occurring on the 15th November at 1930UTC in the vicinity of 07°11'31N 013°16'35W approximately 50nm west of Sherbro Island. Incident complete, vessel and crew safe.  MDAT GOG Comment: After further investigations, the position of the incident was 07°11'31N 013°16'35W and the position the incident was completed is 07°41'00N 013°06'15W | Area F                                       |
| ROBBERY  | F    | 04°54N<br>001°40W       | On the 16th November at 0150UTC, a robbery occured on an MV (NAME WITHHELD) whilst at Takoradi anchorage. Three armed intruders were found by the duty crew who raised the alarm. The intruders threatened the crew before escaping. This incident was reported to the local authorities.  MDAT GOG Comment: Nil   | Port<br>authorities                          |

## **WARNINGS NOTICES RELEASE**

## Nil WARNING Notices issued this week

\_

## **ADVISORIES NOTICES RELEASE**

One Advisory Notice issued this week

MDAT-GOG ADVISORY 001/NOV/2022 Latitude: Longitude: 07°41′00N 013°06′15W

Incident Date: 15/11/2022
Incident Time: 1930UTC

Source: CSO

Issued: 17th NOVEMBER 22 1530UTC

**BOARDING** 

MDAT-GOG have been made aware of a boarding occurring on the 15th November at 1930UTC in the vicinity of 074100N 0130615W approximately 50nm west of Sherbro Island. Incident complete, vessel and crew safe.

## **MDAT-GOG NOTICES RELEASE**

Nil MDAT-GOG Notices issued this week

\_

## MARITIME CRIME REPORTED INSIDE PORT AREA OR ANCHORAGE AREA

One Maritime Crime Activity reported this week

GHANA, Takoradi anchorage area: Robbery.

#### **NOTES**

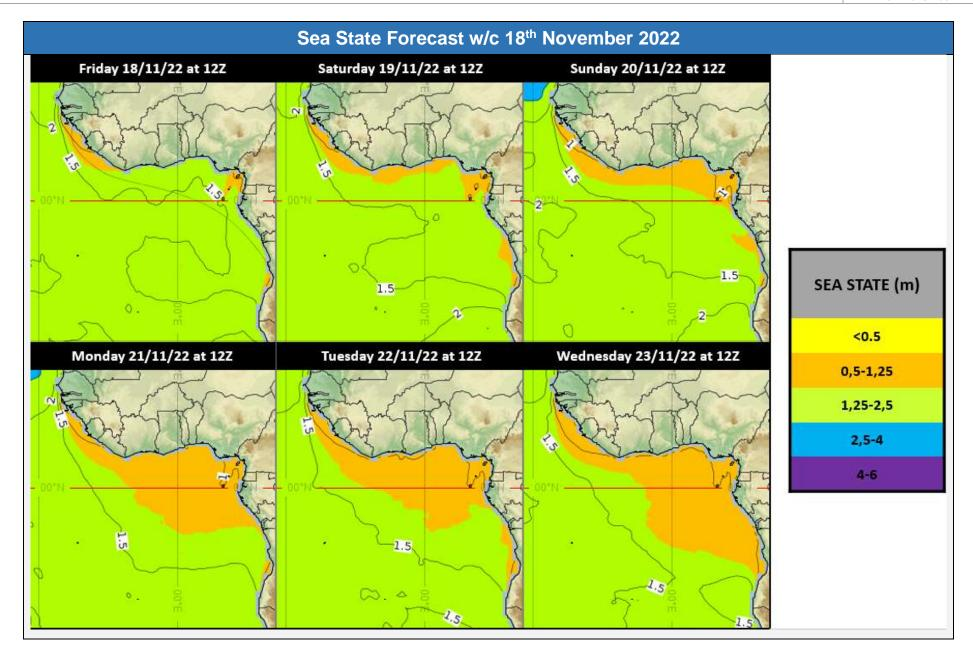
Any queries regarding Advisory Notices ring: 0033 298 22 88 88 only, for further information. ADVISORIES are <u>not</u> classified as Maritime Security Events and have <u>not</u> been verified by MDAT-GoG. This information is provided to inform maritime situational awareness for mariners operating in the region. MDAT-GoG is not responsible for the accuracy of this reporting.

#### **CONTACT**

E-mail: watchkeepers@mdat-gog.org
Phone: +33 2 98 22 88 88 (emergency)
Phone: +33 2 98 22 13 02 (exercise)
Phones and mail are monitored 24/7/365.

Website: https://gog-mdat.org

Twitter: @MDAT\_GoG



## **GENERAL INFORMATION**

The MDAT-GOG has been in operation since 20 June 16. It is a virtual reporting mechanism supporting the interregional architecture defined by the Yaounde Code of Conduct. The primary output from the MDAT-GoG is to contribute by maintaining coherent maritime situational awareness in the central and western African Maritime Space, with the ability to inform and support industry, contributing to the safety and security of the Mariner in the regional maritime domain. All vessels are encouraged to report to the MDAT-GoG using the existing reporting formats. The information supplied by vessels will be treated as commercially confidential.

All details can be found on <u>SHOM Chart 8801CSD</u> or <u>UKHO Chart Q6114</u>, 30 June 2016, to allow vessels to report their vessels when transiting the revised Voluntary Reporting Area (VRA), also described on both security charts with the MDAT-GOG, using the email address <u>watchkeepers@mdat-gog.org</u>. Phone number is monitored permanently (+33 298 22 88 88).

Masters are encouraged to comply with <u>Best Management Practices West Africa (BMP WA)</u> and <u>Global Counter Piracy Guidance</u> during their presence in Voluntary Reporting Area.

MDAT – GoG reports are primarily based upon information sent by vessels using the Voluntary Reporting Scheme. Masters and CSOs are encouraged to report as early as possible, events or sightings with as much detail as possible to allow MDAT-GOG to initiate the appropriate response.

Sometimes incomplete reports cause delay to the issue of warnings and our ability to contact Local Navy assets for assistance. Masters are requested to call MDAT-GoG (+33 298 228888) at the time of any incident occurring. This phone number is monitored permanently (24/7/365).

It is requested the Masters contact MDAT-GoG as soon as possible to facilitate quick actions by the MDAT-GoG and their regional contacts.

#### **Definitions**

**Hijack:** Unauthorised persons have illegally boarded the ship and taken control of the vessel against the will of the Master and crew.

Boarding: An illegal boarding is where the attackers have boarded the ship but have not taken control of the vessel.

**Attempted Boarding:** Close approach or hull-to-hull contact with report that boarding paraphernalia were employed or visible in the approaching boat, but are thwarted by BMP measures, PAST, weather conditions, lack of appropriate equipment, etc.

Attack: The ship has been subjected to an aggressive approach by unidentified craft and weapons have been discharged.

**Suspicious approach**: Definite alteration towards the ship, rapid increase in speed which cannot be accounted for in the prevailing conditions. Sudden changes in course towards ship and aggressive behaviour.

Robbery: Theft realized in territorial waters with threat/violence to crew.

**Theft:** Theft realized in territorial waters with no violence.

Sightings and Irregular Activity: Suspicious activity not associated with the locality or prevailing conditions.

#### ADDITIONAL SOURCES OF INFORMATION

Naval Oceanic and Hydrographic Service (SHOM)
United Kingdom Hydrographic Office (UKHO)
IMB Live Piracy Reports
Global Counter Maritime

#### **CONTACT**

E-mail: watchkeepers@mdat-gog.org
Phone: +33 2 98 22 88 88 (emergency)
Phone: +33 2 98 22 13 02 (exercise)
Phones and mail are monitored 24/7/365.

Website: https://gog-mdat.org

Twitter: @MDAT GoG